

Project Overview



Proposed Solar Project

Transmission Line Proposed New Alignment

Affected Line Segment Structures to be Replaced

Reference Features Planned McFarland Solar

Facility Planned McFarland Substation

Railroad

Road

Hoodoo Wash Switchyard

Land Ownership

Bureau of Land Management Yuma County Right-of-

5S 12W Section 34 NAD 1983 UTM Zone 12N 113.4892°W 32.952°N

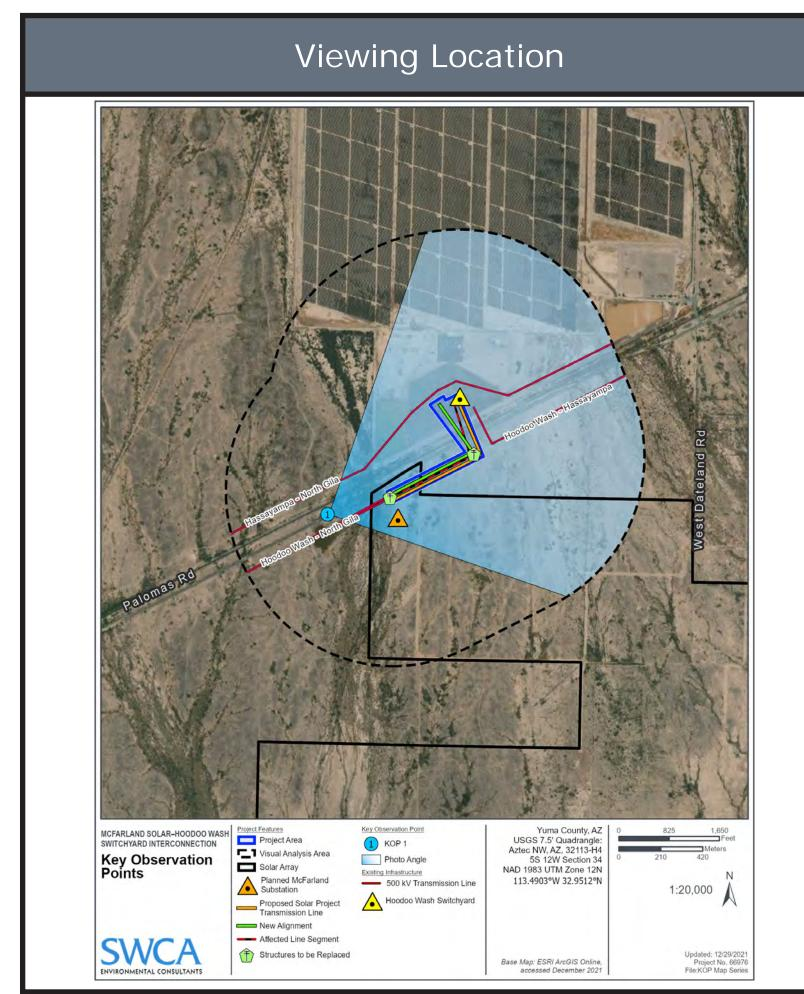




Base Map: ESRI ArcGIS Online, accessed December 2021

Updated: 12/21/2021 Project No. 66976 File:Site Map-ENV







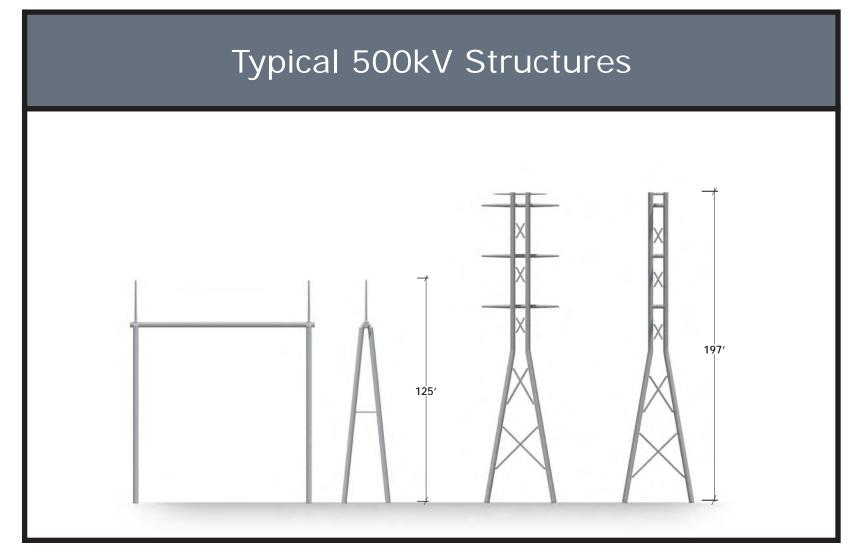



Photo Date and Time: August 31, 2021, 9:00 am

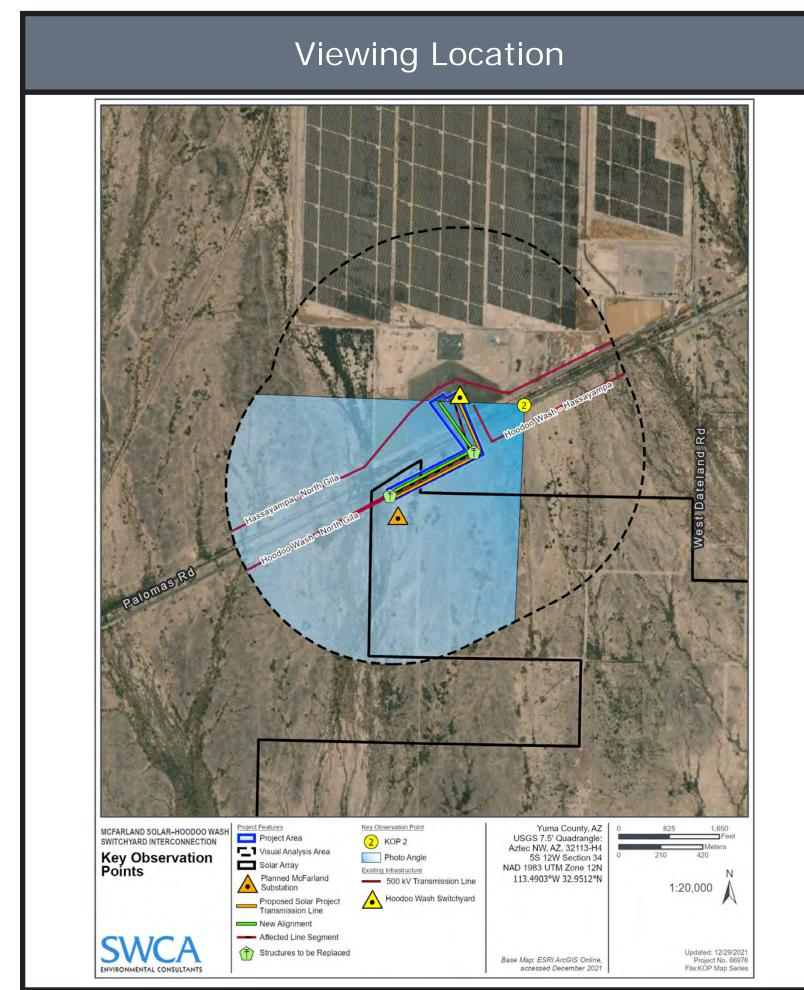
View Location: Approximate distance to nearest new structure from photo location is 0.11 miles.

Simulations were prepared using information provided by APS. Structure locations, colors, and heights may be different based on final engineering and design.











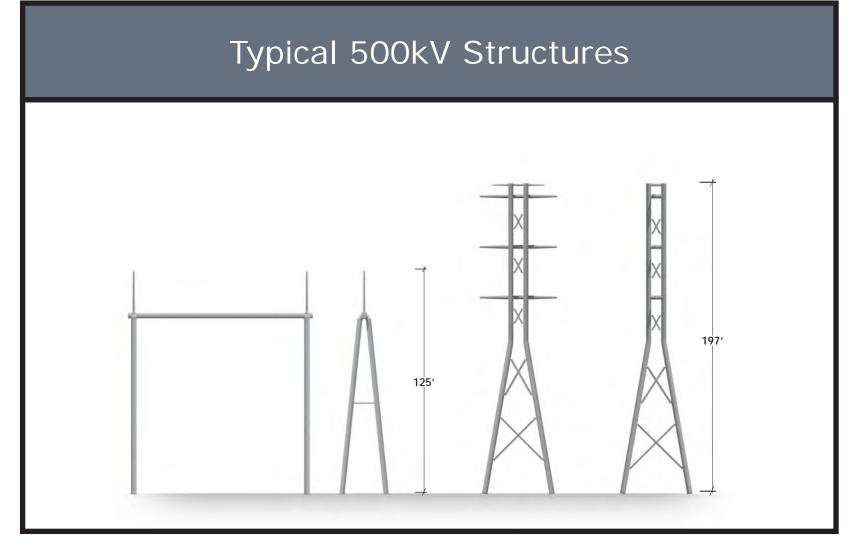


Photo Date and Time: August 31, 2021, 9:15 am

View Location: Approximate distance to nearest new structure from photo location is 0.32 miles.

Simulations were prepared using information provided by APS. Structure locations, colors, and heights may be different based on final engineering and design.



